DEPARTMENT OF TRANSPORTATION

OFFICE OF THE DIRECTOR P.O. BOX 942873, MS-49 SACRAMENTO, CA 94273-0001 PHONE (916) 654-6130 FAX (916) 653-5776 TTY 711 www.dot.ca.gov

Serious drought. Help save water!

October 29, 2014

Ms. Diane Boyer-Vine Legislative Counsel State Capitol, Room 3021 Sacramento, CA 95814

Mr. Gregory Schmidt Secretary of the Senate State Capitol, Room 3044 Sacramento, CA 95814

Mr. E. Dotson Wilson Chief Clerk of the Assembly State Capitol, Room 3196 Sacramento, CA 95814

Dear Ms. Boyer-Vine, Messers. Schmidt and Wilson:

I am pleased to transmit the California Department of Transportation's (Caltrans) report entitled "2014 Coastal Anadromous Fish Passage Assessment and Remediation Progress Report" prepared pursuant to California Streets and Highway Code Section 156, Chapter 589, Statutes of 2005 (Senate Bill 857, Kuehl).

Distribution to the Legislature has been made by Caltrans pursuant to California Government Code 9795. This report can be found at http://www.dot.ca.gov/reports-legislature.htm.

Sincerely,

MALCOLM DOUGHERTY

Director

Enclosure



Annual Report to the Legislature For Calendar Year 2013

COASTAL ANADROMOUS FISH PASSAGE ASSESSMENT AND REMEDIATION PROGRESS REPORT



*Chadd Creek (D1) Fish Passage structure

Prepared: October 2014

Prepared by the California Department of Transportation

Division of Environmental Analysis

Table of Contents

Executive summary Page 3
Related Policy and Regulation Page 5
Table 1 - Figure 1 - 2013 Completed Fish Passage Remediation Page 6
Table 2 - Figure 2 - 2013 Completed Fish Passage Assessments Page 7
Table 3 - Active Fish Passage Remediation Projects Page 8
Figure 3 – Active Fish Passage Remediation Projects Page 10
Table 4 - Priority Fish Passage Barriers for Remediation Page 11
Figure 4 - Priority Fish Passage Barriers for Remediation Page 13
Programmatic Environmental Review Process Page 14
Appendix A – Completed Fish Passage Remediated, 2006 – 2013 Page 15

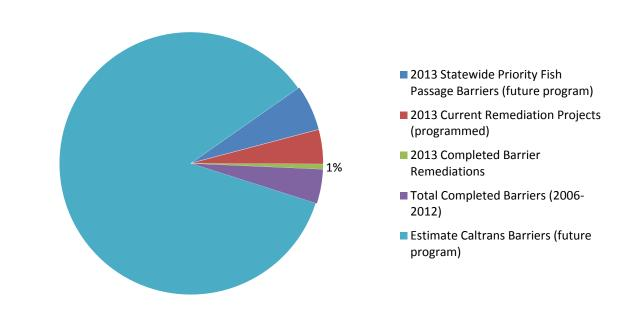
Executive Summary

The purpose of this report is to provide fish passage assessment and remediation information regarding state highways barrier locations, for which the California Department of Transportation (Caltrans) is responsible. This report updates Caltrans' progress and describes assessment and remediation activities between January 1 and December 31, 2013.

Fish Passage Program Accomplishments	
2013 - Completed Barrier Remediations	4
2013 - Completed Passage Assessments	4
Current Remediation Projects (programmed)	27
Statewide Priority Fish Passage Barriers (future program)	36
Total Remediated Fish Passage Barriers (Jan 1, 2006 to Dec 31, 2013)	31
Estimated Caltrans barriers, per the Passage Assessment Database (PAD),	569
maintained by California Department of Fish & Wildlife (CDFW)	

- Caltrans has worked with CDFW to create the <u>first combined priority list</u> of fish passage barriers on the state highway system.
- <u>Five</u> new fish passage remediation projects have been programmed since the last annual report (pages 8 & 9).
- There are <u>twenty-nine</u> prioritized locations that have been added since the last annual report (pages 11 & 12), in coordination with CDFW.

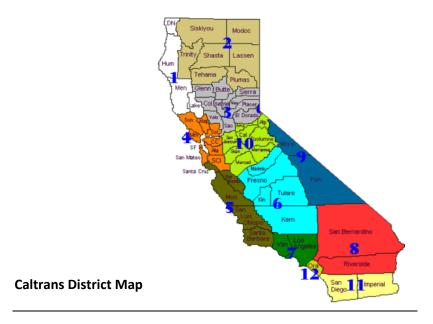
Fish Passage Program



Caltrans Fish Passage Barriers by District (all future program locations)										
District	District Estimated Fish 2013 Priority									
	Passage Barriers	Locations								
1 – Eureka	322	11								
2 - Redding	56	9								
3 - Marysville	6	0								
4 - Oakland	72	10								
5 – San Luis Obispo	87	2								
6 – Fresno	0	0								
7 – Los Angeles	23	2								
10 – Stockton	0	0								
11 – San Diego	2	2								
12 - Orange	1	0								
TOTAL	569	36								

^{*}Per the Passage Assessment Database (PAD)

- In coordination with CDFW, Caltrans has completed a quality assurance/quality control
 review (QA/QC) of all state highway locations within the PAD. The purpose of the QA/QC
 was to review and remove duplicate locations and locations that do not correlate with state
 highway facilities to determine where additional fish passage assessments are needed. The
 above table, Caltrans Fish Passage Barriers by District, lists existing fish passage barriers, in
 all district with current or history anadromous fish habitat, as provided by the PAD QA/QC
 effort.
- Related to the above bullet, Caltrans has funded a task order to assess identified stream
 crossings, statewide, to investigate additional fish passage barriers that may exist. The
 scope of this effort is currently in development. The task order was executed Oct 1, 2014.



Page 4 of 16

Related Policy & Regulation

This report is in accordance with Article 3.5 of Chapter 1 of Division 1 of the Streets and Highways Code (SB 857, Kuehl), which took effect January1, 2006. The law directs Caltrans to prepare an annual report describing the status of progress on locating, assessing and remediating barriers to anadromous fish passage on the State Highway System (SHS). SB 857 also directs Caltrans to report progress on developing a programmatic environmental review process to streamline permitting for fish passage barrier locations. Caltrans has issued policy and guidance for fish passage assessments and reporting protocols to the PAD.

In California, salmon and steelhead are listed under the Federal Endangered Species Act (FESA) and the California Endangered Species Act (CESA), as shown in the table below.

	State and Federal Anadromous Species Listing								
Species	Range	Federal/State Listing							
Coho	Oregon to Northern CA coast Oregon (N Punta Gorda)	Threatened							
Coho	Central CA coast (S. Punt Gorda to Monterey Bay)	Endangered							
Chinook	California Coastal – Klamath River to Russian River	Threatened							
Chinook	Central Valley Spring – Sacramento & Feather River	Threatened							
Chinook	Sacramento River Winter – Sac River & tributaries	Endangered							
Steelhead	Northern CA Coastal – Redwood Creek to Gualala River	Threatened							
Steelhead	CA Central Valley – Sacramento, San Joaquin Rivers &	Threatened							
	tributaries								
Steelhead	Central CA Coast – Russian River to Aptos Creek	Threatened							
Steelhead	Southern Central CA Coastal – Pajaro River to, but not	Threatened							
	including, Santa Maria River								
Steelhead	S. CA Coast – Santa Maria River to U.S./Mexico Border	Endangered							

2013 Completed Fish Passage Remediation

Four fish passage remediation projects were completed in 2013. Table 1, 2013 Completed Fish Passage Remediation, contains information on the four locations. Below Table 1 is Figure 1, showing the locations that are listed in Table 1.

Table	1 – 2013	Completed	l Fish Pa	issage l	Remedia	ition	
Мар	Caltrans	County	Route	Post	Pad ID	Stream Name	Project Name
#	District			Mile	#		
1	1	Del Norte	197	2.12	720982	Peacock Creek	Peacock Creek
							Emergency
							Project
2	1	Humboldt	299	4.2	716742	Hall Creek	Mad River Bridges
							Replacement -
							Mitigation
3	1	Mendocino	1	92.8	706958	Dunn Creek	10 Mile Bridge
							Replacement
							Mitigation
4	1	Mendocino	101	83.99	706987	Rattlesnake	Rattlesnake Creek
						Creek	Fish Passage
							Remediation

Figure 1 - 2013 Completed Fish Passage Remediation

The fish passage remediation projects, above, which were completed in 2013 were initiated due to mitigation needs for bridge replacement projects (Dunn & Hall Creek), an emergency culvert repair (Peacock Creek) and maintenance upgrades that were needed (Rattlesnake Creek).



2013 Completed Fish Passage Assessments

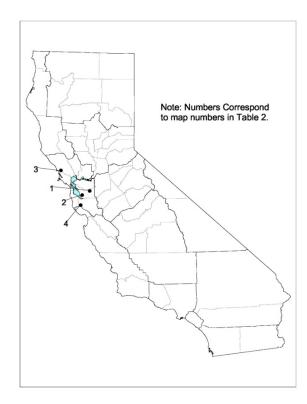
Four fish passage assessments were completed in 2013. Table 2, <u>2013 Completed Fish Passage Assessments</u>, contains information on assessment locations. Below Table 2 is Figure 2, showing the locations that are listed in Table 2.

	Table 2 – 2013 Completed Fish Passage Assessments										
Мар	Caltrans	Report	County	Route	Post	PAD ID	Stream	Tributary to			
#	District	Date			Mile	#	Name				
1	4	2/27/13	Alameda	580	11.04	758578	Arroyo Seco	Arroyo de la			
								Laguna			
2	4	2/27/13	Alameda	880	10.66	758579	Crandall	Alameda			
							Creek	Creek			
3	4	3/01/13	Marin	1	50.5	732678	Americano	Estero			
							Creek	Americano			
4	4	12/5/13	Santa	9	3.6	733926	Booker	Saratoga			
			Clara				Creek	Creek			

^{*}Location 4 is a private diversion structure that is under the state highway.

Figure 2 - 2013 Completed Fish Passage Assessments

District 4 (Oakland) staff completed above assessments, as required, for work within planned SHS project locations.



Active Fish Passage Remediation Projects

Caltrans has 27 projects that are currently underway, to remediate fish passage barrier locations. Table 3, <u>Active Fish Passage Remediation Projects</u>, contains information on the current remediation project locations. Locations listed in the table below are either funded through construction, or partially funded for planning, design or permitting. Figure 3, (pg 10), is a map of locations that are listed in Table 3. The locations that are <u>bold and underlined</u> are new to the 2013 Fish Passage Annual Report.

Table	Table 3 – Active Fish Passage Remediation Projects										
Map	Caltrans	County	Route	Post	Estimated	PAD ID	Stream Name	Project Name			
#	District			Mile	CCA Date ¹	#					
1	1	Mendocino	101	44.0	8/1/2019	713107	Unnamed				
							tributary to	Willits Bypass			
							Haehl Creek	Mitigation			
2	1	Mendocino	101	44.5	8/1/2019	712894	Unnamed				
							tributary to	Willits Bypass			
							Haehl Creek	Mitigation			
3	1	Mendocino	101	48.1	8/1/2019	705136	Upp Creek	Willits Bypass			
4	1	Mendocino	101	52.25	10/1/2015	707085	South Fork	Willits Bypass			
							Ryan Creek	Mitigation			
5	1	Mendocino	101	52.4	8/1/2015	707086	North Fork	North Fork			
							Ryan Creek	Ryan Creek			
6	1	Mendocino	101	66.5	10/1/2015	707096	Ten Mile Creek	36 Culverts			
<u>7</u>	<u>1</u>	<u>Mendocino</u>	<u>101</u>	<u>89.04</u>	<u>10/15/2016</u>	<u>706954</u>	<u>Cedar Creek</u>	<u>Cedar Creek</u>			
8	1	Mendocino	128	20.15	7/3/2015	707196	Unnamed	22 Culverts ²			
9	1	Mendocino	128	21.8	9/15/2015	707199	Clow Creek	22 Culverts			
10	1	Mendocino	128	27.5	9/15/2015	707205	Graveyard	22 Culverts			
							Creek				
11	1	Mendocino	128	36.6	9/15/2015	707208	Lost Creek	22 Culverts			
12	1	Mendocino	128	39.8	9/15/2015	707210	Beebe Creek	22 Culverts			
13	2	Shasta	299	32.2	11/3/2015	737295	Yank	Bella Diddy			
							Creek/Lemm	Roadway			
							Creek Bridge	Rehabilitation			
14	2	Siskiyou	96	56.0	1/16/2015	707168	Fort Goff Creek	Fort Goff			
								Creek Fish			
								Passage			

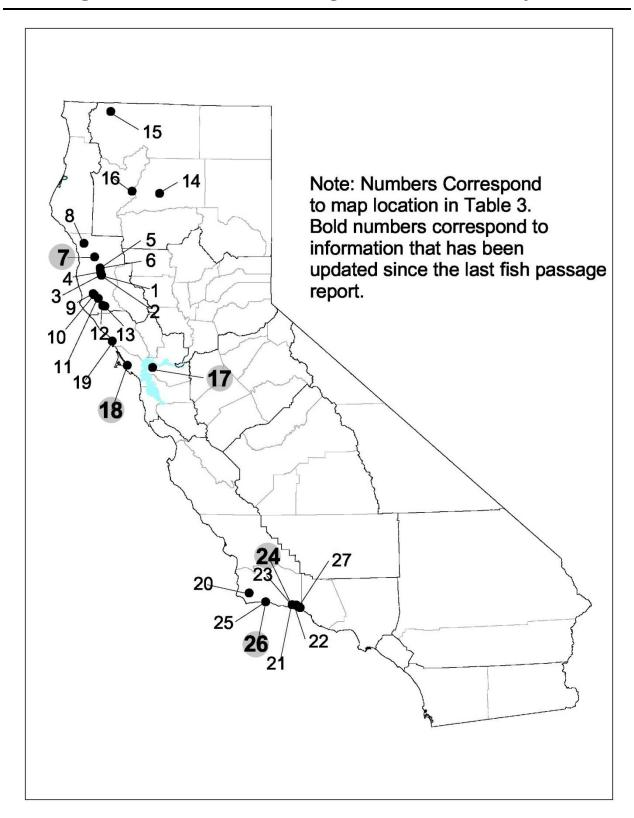
 $^{^{\}mathrm{1}}$ Estimated Construction Contract Acceptance (CCA) dates.

² 22 culverts; only 5 of the 22 culverts have fish passage issues, all 5 are listed in this table.

Table 3 – Active Remediation Projects										
Мар	Caltrans	County	Route	Post	Estimated	PAD ID	Stream Name	Project Name		
#	District			Mile	CCA Date ¹	#				
15	2	Trinity	299	68.0	9/15/2014	720511	Little Grass	Trinity Dam		
							Valley Creek	Boulevard		
								Fish Ladder		
16	2	Trinity	299	68.2	9/15/2014	735688	Little Grass	Trinity Dam		
							Valley Creek	Boulevard		
								Fish Ladder		
<u>17</u>	<u>4</u>	<u>Contra</u>	<u>80</u>	<u>8.4</u>	<u>10/15/15</u>	<u>723716</u>	Pinole Creek	Pinole Creek		
		<u>Costa</u>						Fish Passage		
<u>18</u>	<u>4</u>	<u>Marin</u>	1	24.77	10/30/18	732502	Tributary to	Olema Creek		
							Olema Creek	<u>Culvert</u>		
								Replacement		
19	4	Sonoma	1	15.1	2/1/2016	733223	Scotty Creek	Gleason		
								Beach		
								Highway		
								Realignment		
20	5	Santa	1	15.6	4/1/2015	700085	Salsipuedes	Salsipuedes		
		Barbara					Creek	Bridge		
								Replacement		
21	5	Santa	101	5.6	1/5/2022	734310	Arroyo Parida	South Coast		
		Barbara					Creek	HOV		
22	5	Santa	101	9.4	1/5/2022	705161	Romero Creek	South Coast		
		Barbara						HOV		
23	5	Santa	101	9.6	1/5/2022	734342	San Ysidro	South Coast		
		Barbara					Creek	HOV		
24	<u>5</u>	<u>Santa</u>	<u>101</u>	0.0	1/5/2022	707368	Rincon Creek	South Coast		
		Barbara						HOV		
25	5	Santa	101	38.8	9/15/2015	707403	Tajiguas Creek	Tajiguas Fish		
		Barbara						Passage		
<u>26</u>	<u>5</u>	<u>Santa</u>	<u>101</u>	2.2	5/1/2020	707182	<u>Carpinteria</u>	Highway 101		
	_	Barbara					Creek	Linden/		
								Casitas Pass		
27	5	Santa	192	15.5	9/4/2017	706239	Arroyo Parida	Arroyo Parida		
		Barbara				1	Crk	Creek		

^{*}Projects that are bold and underlined are new to the list, for the 2013 Fish Passage Annual Report.

Figure 3 - Active Fish Passage Remediation Projects



Priority Fish Passage Barriers for Remediation

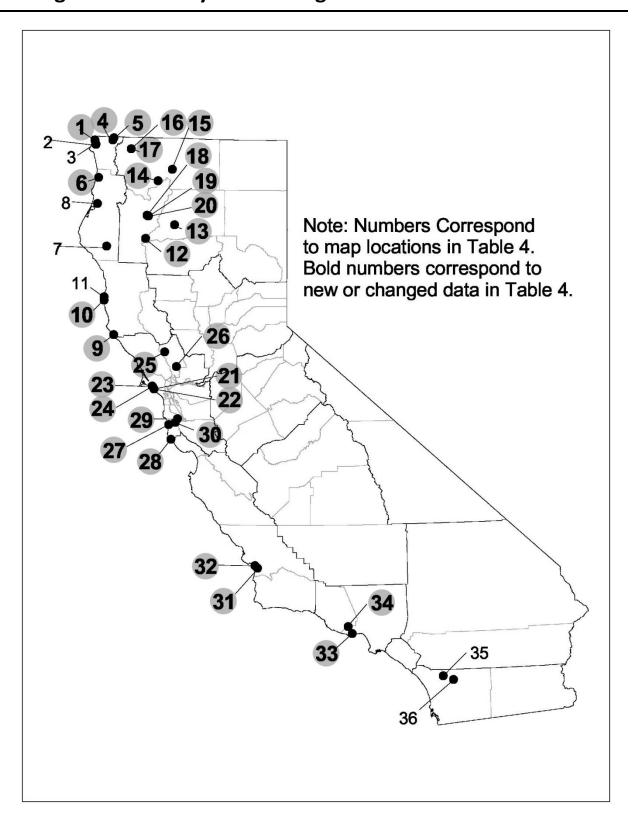
Caltrans has worked with CDFW to create the first combined priority list of known fish passage barriers located on the State Highway System. Table 4, <u>Priority Fish Passage Barriers for Remediation</u>, is listed below. All listed crossings have equal priority at this time. Caltrans continues to work with resource agency partners toward the development of a statewide fish passage barrier ranking and optimization system. The locations that are <u>bold and underlined</u> are locations that are new to the 2013 Fish Passage Annual Report. There are 29 new locations identified on the priority table.

Table	4 – Prio	rity Fish Pass	sage Ba	rriers fo	r Remedia	ation	
Мар	Caltrans	County	Route	Post	PAD ID#	Stream Name	Tributary to
#	District			Mile			
<u>1</u>	<u>1</u>	Del Norte	<u>101</u>	<u>39.78</u>	707134	Dominie Creek	Smith River
2	1	Del Norte	197	5.0	707143	Sultan Creek	Smith River
3	1	Del Norte	197	6.2	707142	Little Mill Creek	Smith River
<u>4</u>	<u>1</u>	Del Norte	<u>199</u>	<u>31.31</u>	707137	Griffin Creek	Middle Fork Smith
							<u>River</u>
<u>5</u>	<u>1</u>	<u>Del Norte</u>	<u>199</u>	<u>34.04</u>	<u>712954</u>	Broken Kettle	Elk Creek
						<u>Creek</u>	
<u>6</u>	<u>1</u>	<u>Humboldt</u>	<u>101</u>	<u>124.49</u>	<u>713025</u>	<u>Little Lost Man</u>	<u>Prairie Creek</u>
7	1	Humboldt	254	4.2	707157	Fish Creek – Ave	South Fork Eel
						of the Giants	River
8	1	Humboldt	299	2.97	713051	Essex Gulch	Mad River
<u>9</u>	<u>1</u>	<u>Mendocino</u>	<u>1</u>	<u>4.64</u>	<u>713068</u>	Fish Rock Gulch	Pacific Ocean
<u>10</u>	<u>1</u>	<u>Mendocino</u>	<u>1</u>	<u>54.62</u>	<u>707070</u>	<u>Doyle Creek</u>	Pacific Ocean
11	1	Mendocino	1	58.78	707072	Digger Creek	Pacific Ocean
<u>12</u>	<u>2</u>	<u>Shasta</u>	<u>36</u>	<u>3.57</u>	<u>737281</u>	Harrison Gulch	Middle Fork
							<u>Cottonwood</u>
<u>13</u>	<u>2</u>	<u>Shasta</u>	<u>273</u>	<u>18</u>	<u>707132</u>	Sulphur Creek	Sacramento River
<u>14</u>	<u>2</u>	<u>Siskiyou</u>	<u>3</u>	<u>6.5</u>	<u>707148</u>	Big Mill Creek	Scott River
<u>15</u>	<u>2</u>	<u>Siskiyou</u>	<u>5</u>	<u>27.18</u>	<u>720504</u>	Parks Creek	<u>Shasta River</u>
<u>16</u>	<u>2</u>	<u>Siskiyou</u>	<u>96</u>	<u>43.2</u>	<u>720541</u>	Cade Creek	Klamath River
<u>17</u>	<u>2</u>	<u>Siskiyou</u>	<u>96</u>	<u>56.9</u>	<u>707169</u>	<u>Portuguese</u>	Klamath River
						<u>Creek</u>	
<u>18</u>	<u>2</u>	<u>Trinity</u>	<u>299</u>	<u>49.6</u>	<u>720523</u>	West Weaver Crk	<u>Trinity River</u>
<u>19</u>	<u>2</u>	<u>Trinity</u>	<u>299</u>	<u>51.2</u>	<u>737674</u>	Sydney Gulch	<u>Trinity River</u>
<u>20</u>	<u>2</u>	<u>Trinity</u>	<u>299</u>	<u>51.4</u>	<u>735941</u>	Garden Gulch	Trinity River
<u>21</u>	<u>4</u>	<u>Marin</u>	<u>1</u>	<u>22.67</u>	<u>706059</u>	John West Fork	Olema Creek
<u>22</u>	4	<u>Marin</u>	<u>1</u>	22.78	706058	Giacomini Gulch	Olema Creek

Table	Table 4 – Priority Fish Passage Barriers for Remediation										
Мар	Caltrans	County	Route	Post	PAD ID#	Stream Name	Tributary to				
#	District	-		Mile			-				
23	4	<u>Marin</u>	1	18.69	706078	McCurdy Creek	Pine Gulch Creek				
							(Bolinas Lagoon)				
24	4	<u>Marin</u>	1	18.69	706079	North Fork	McCurdy Creek/				
						McCurdy Creek	Pine Gulch Creek				
<u>25</u>	<u>4</u>	Napa	29	33.17	705459	Ritchie Creek	Napa River				
26	<u>4</u>	Napa	121	9.3	758605	Sarco Creek	Miliken Creek				
<u>27</u>	4	San Mateo	<u>1</u>	4.32	705302	<u>Whitehouse</u>	Pacific Ocean				
						<u>Creek</u>					
<u>28</u>	<u>4</u>	San Mateo	<u>1</u>	22.75	716835	Lobitos Creek	Pacific Ocean				
<u>29</u>	<u>4</u>	San Mateo	<u>84</u>	19.25	705768	Bear Creek	San Francisquito				
<u>30</u>	<u>4</u>	San Mateo	<u>84</u>	19.98	705768	West Union	Bear Creek/San				
						<u>Creek</u>	Francisquito Creek				
<u>31</u>	<u>5</u>	San Luis	<u>1</u>	22.8	700040	<u>Pennington</u>	Chorro Creek				
		<u>Obispo</u>				<u>Creek</u>					
<u>32</u>	<u>5</u>	San Luis	<u>101</u>	<u>16.4</u>	707126	Pismo Creek	Pacific Ocean				
		<u>Obispo</u>									
<u>33</u>	<u>7</u>	Los Angeles	<u>1</u>	<u>50.3</u>	<u>705781</u>	Solstice Creek	Pacific Ocean				
<u>34</u>	<u>7</u>	<u>Ventura</u>	<u>101</u>	0.0	<u>707368</u>	Rincon Creek	Pacific Ocean				
35	11	San Diego	76	29.5	712680	Pauma Creek	San Luis Rey River				
36	11	San Diego	76	45.5	735076	Wigham Creek	San Luis Rey River				

^{*}Projects that are bold and underlined are new to the list, for the 2013 Fish Passage Annual Report.

Figure 4 - Priority Fish Passage Barriers for Remediation



Programmatic Environmental Review Process

Caltrans and the National Oceanic and Atmospheric Administration (NOAA) finalized a Programmatic Biological Opinion (PBO) on October 18, 2013. The geographic scope of the programmatic is for coastal drainages from the Oregon border to Santa Cruz County and is consistent with the range of Coho salmon, which are endangered in California. The PBO streamlines the majority of fish passage improvement activities that can be characterized as either routine maintenance or small projects. Routine maintenance includes culvert repair, culvert cleaning, vegetation management, and some categories of small projects to include culvert installation, weir and baffle installation and small bridge construction.

Caltrans continues to work on a programmatic agreement with the U.S. Fish and Wildlife Service (USFWS) and CDFW to streamline similar consultations. Caltrans has recently reinitiated programmatic discussions with the USFWS and both parties are working together to define the species, activities and associated impacts that are proposed for inclusion in the renewed programmatic effort. During preliminary discussions with CDFW, management has conveyed a continued interest in streamlining permitting efforts for routine activities, to include fish passage. CDFW has identified staff who will be working with Caltrans on this effort.

Appendix A – Completed Fish Passage Remediations

Senate Bill 857 was enacted into law effective January 1, 2006. Appendix A is a list of all fish passage barriers that Caltrans has remediated since SB 857 was enacted, to the end of the reporting period for the previous Annual Report, December 31, 2013.

Appe	ndix A –	Completed	Fish Pas	sage R	emediat	ions	
Map #	Caltrans District	County	Route	Post Mile	PAD ID #	Stream Name	Project Name
1	1	Del Norte	101	4.04	737008	Unnamed Tributary	Tributary to Elk Creek
2	1	Del Norte	101	43.7	715563	Lopez Creek	Smith River Widening
<u>3</u>	<u>1</u>	<u>Del Norte</u>	<u>197</u>	2.12	720982	Peacock Creek	Peacock Creek Emergency Project
4	1	Humboldt	101	40.7	722447	Chadd Creek	Chadd Creek Fish Passage
5	1	Humboldt	101	115.3	737005	Unnamed Tributary	Stone Lagoon
6	1	Humboldt	169	22.37	706138	Cappell Creek	Four Bridges Project
<u>7</u>	1	<u>Humboldt</u>	299	4.2	716742	Hall Creek	Mad River Bridges Replacement - Mitigation
8	1	Mendocino	1	62.5	737008	Unnamed Tributary	Culvert Rehab Trib to Pudding Creek
<u>9</u>	<u>1</u>	Mendocino	1	92.8	706958	Dunn Creek	10 Mile Bridge Replacement Mitigation
10	1	Mendocino	101	81.4	706986	Rattlesnake Creek	Rattlesnake Creek
<u>11</u>	1	Mendocino	<u>101</u>	83.99	706987	Rattlesnake Creek	Rattlesnake Creek Fish Passage
12	1	Mendocino	101	99.0	707115	Red Mountain Creek	Confusion Hill Mitigation
13	1	Mendocino	128	49.66	707220	Edwards Creek	Edwards Creek Fish Passage

Appe	ndix A –	Completed	Fish Pas	sage R	emediat	ions	
Map	Caltrans	County	Route	Post	PAD ID	Stream Name	Project Name
#	District	_		Mile	#		
14	1	Mendocino	128	39.37	707209	Beebe Creek	Beebe Creek
							Storm Damage
15	1	Mendocino	128	39.95	707211	John Hatt Creek	Beebe Storm
							Damage
16	1	Mendocino	128	39.95	707212	John Hatt Creek	Beebe Storm
							Damage
17	1	Mendocino	128	39.95	713145	John Hatt Creek	Beebe Storm
							Damage
18	2	Shasta	299	20.7	737289	Salt Creek	Salt Creek Fish
							Passage Project
19	2	Siskiyou	96	56.0	707168	Fort Goff Creek	Fort Goff Creek
							Fish Passage
20	2	Siskiyou	96	65.4	707147	O'Neil Creek	O'Neil Creek Fish
							Passage
21	2	Tehama	5	16.9	737006	Elder Creek	Elder Creek Scour
							Mitigation Project
22	2	Tehama	5	28.1	737007	Dibble Creek	Elder & Dibble
							Creek Scour Mit
23	2	Tehama	99	14.0	737012	Craig Creek	Craig Creek and
							Sunset Canal
	_						Bridges Project
24	2	Tehama	99	15.6	737013	Sunset Canal	Sunset Canal
							Bridge
25	4	Napa	121	1	733333	Huichica Creek	Duhig Rd Realign
							Curves and Widen
3.0	F	Carata	101	22.0	707200	El Canitan Craal	Shoulder
26	5	Santa	101	33.9	707398	El Capitan Creek	El Capitan Creek
27	5	Barbara	101	41.0	707405	Arrovo Hondo	Arrovo Hondo
27	5	Santa Barbara	101	41.0	707405	Arroyo Hondo Creek	Arroyo Hondo
20	5		101	47.2	706669		Caviata Crook
28) 5	Santa Barbara	101	47.2	700009	Gaviota Creek	Gaviota Creek
29	5	Santa Cruz	1	10.0	706703	Valencia Creek	Tributary to
29)	Janua Cruz	1	10.0	/00/03	valencia Creek	Aptos Creek
30	5	Santa Cruz	1	17.4	735367	Branciforte	Branciforte Creek
30		Janta Cluz	*	17.4	/3330/	Creek	and Carbonera
						Cicck	Creek
31	7	Ventura	150	28.7	723744	Santa Paula	Santa Paula Creek
J1	,	Ventura		20.7	,23,44	Creek	Januar adia Cicck
	1	ļ	ļ	ļ	<u> </u>	J 3. CCN	<u> </u>

^{*}Projects that are bold and underlined are new to the list, for the 2013 Fish Passage Annual Report.