District 08 Mobility Performance Report

2019 Third Quarter

DEPARTMENT OF TRANSPORTATION DISTRICT 8 DIVISION OF OPERATIONS TMS SUPPORT January 8, 2020

District 08 Mobility Performance Report

2019 Third Quarter

EXECUTIVE SUMMARY

Overview

Caltrans District 8 covers approximately 28,650 square miles of land, making it the largest district in California. District 8 consists of two counties; San Bernardino and Riverside. Both counties are in Southern California and part of the Inland Empire. Riverside County has an estimated population of 2.4 million residents while San Bernardino County is estimated at 2.2 million residents. With a total of 4.6 million residents, District 8 comprises of twelve percent of California's total population.

The quarterly Mobility Performance Report compares the data from the current quarter with over a year ago as well as the previous quarter, for the following performance measures:

- Vehicle Miles of Travel (VMT)
- Vehicle Hours of Delay (VHD)
- Lost Lane Miles (LLM)

- Delay by County and Route
- Detector Health
- Bottleneck Locations

District 08 Mobility Performance Report 1/8/2020

Vehicle Detector Stations installed on urban-area freeways are continuously collect data and are strategically placed at locations where congestion is regularly experienced. The MPR uses the data collected from Caltrans Performance Measurement System (PeMS) to produce this report and conduct traffic studies. This report presents congestion information at two speed thresholds: delay from vehicles traveling below 35 miles per hour (mph), and delay from vehicles traveling below 60 mph. The 35-mph threshold represents severe congestion, while delay at 60 mph represents all congestion. These thresholds are set by Caltrans and are based upon engineering experience and District input.

1

FINDINGS

Vehicle Miles Traveled (VMT) in District 8 during the third quarter of 2019 was 5.5 billion miles, which was a 24.5 percent decrease when compared to VMT from a year ago and a 0.2 percent increase from the previous quarter.

In the third quarter of 2019, at the 35mph speed threshold, Riverside County exhibited 1.89 million vehicle hours of delay followed by San Bernardino County at 1.56 million. Total delay in District 8 equaled 3.5 million VHD for 35mph speed threshold. This was a 7.4 percent increase from the previous quarter, and a 21.2 percent increase when compared to the same quarter over a year ago. The 60-mph speed threshold saw a similar trend, during the second quarter of 2019, total delay equaled 8.6 million VHD, which was a increase in delay by 5.2 percent from last quarter and a 9.8 percent increase in delay for the same quarter over a year ago.

The busiest day of the week as far as congestion for the third quarter was Thursday with 134,000 hours of delay for speed under 60 mph followed by Friday with 127,000 hours and Monday, Tuesday and Wednesday with 107,000 hours.

Rank	Freeway	Approximate Location	Period	Begin CA Postmile	Avg Extent (Miles)	Total Delay (veh-hrs)
1	SR91-W	Green River	AM	R.995	4.41	291,545.40
2	l15-N	Winchester Rd	PM	6.8	6.03	224,778.40
3	l210-E	Milliken	PM	8	5.90	74,533.10
4	l15-N	4th Street	PM	3.2	1.15	73,093.20
5	I10-E	Fontana Rest Area	PM	13.8	3.35	69,616.80
6	I15-S	Cajalco Road	PM	36.8	2.65	66,447.70
7	SR71-S	Rte71/91 s/o Prado Dam	AM	2.5	3.42	61,494.10
8	I15-S	Jurupa	PM	.969	1.60	53,385.80
9	SR91-W	Lincoln	AM	5.28	1.02	46,880.30
10	l215-S	Van Buren Blvd	PM	R33.463	3.23	46,554.70

Top Ten Bottlenecks for 2019 Third Quarter:

PROJECT STATUS

The following District 8 projects which are separated by county are currently in construction for the year of 2018 and 2019. These projects will relieve congestion in District 8 however, during the construction phase there might be an increase in delay during off-peak periods due to lane closures.

Riverside County:

EA: 08-0A0204 DA: 08-1617	FI	REVISED:11-05-2018 FHWA: STPLN - 5956 (262)			
Project Time Began: September 24, 2018 Location : Interstate 215 at Scott Road Interchange Improvement in the City of Menifee Delivery : 215 Interchange Improvement @ Scott Road	t <mark>F</mark>	<mark>RIV-215-</mark> I	<mark>R14.80(2</mark>	3.82) / 16.20(26.07)	
PROJID.: 0800000018 EA: 08-0A4904			FHWA:	REVISED:06-29-2016	
Project Time Began: April 04, 2011 Location : IN RIVERSIDE COUNTYIN MURRIETA FROM 0.3 MILE 0.6 MILES NORTH OF CALIFORNIA OAKS AVENUE UNDERCRO Delivery : BRIDGE WIDENING, TRAFFIC AND DRAINAGE IMPRO	SSING	3	RIV-015 10.90(1	<mark>5-10.30(16.58) /</mark> 7.54)	
PROJ I.D.: 0800000136 EA: 08-0F540 EP: 08-14-N-DP-0075 DA: 08-1468	FHWA	A:		REVISED:03-15-2017	
Project Time Began: January 31, 2014 P.E. Period Began: September 20, 2017 Location : 08-RIV-91-00.0/14.0, 08-RIV-15-34.0/46.0, 12-ORA- R14.0.R18.91 Delivery : Corridor Improvement Project		IV-015-R34.00(R54.72) / 46.00(R74.03) IV-091-R0.00(R0.00) / 14.00(R22.53)			
PROJ I.D.: 0800000301 EA: 08-0J4404 EP: 08-14-A-OP-0729 DA: 08-1574	,	FHW	A: STPL	REVISED:05-23-2019 N-5956(234)	
Project Time Began: May 18, 2015 P.E. Period Began: June 01, 2019 Location : In Riverside County, In the City of Menifee on Intersta at Newport Road Interchange Improvements Delivery : Interchange Improvement	te 215		-215-R17 30(31.06)	<mark>.40(28.00)</mark> /	
PROJ I.D.: 0800000308 EA: 08-0J6104		FHW	A:	REVISED:01-19-2018	
Project Time Began: October 16, 2017 Location : Interstate 15/Cajalco Road Interchange. In the City of between El Cerrito and Weirick Roads. Delivery : Interchange Improvements & Reconstruction	Coror	na <mark>RIV-</mark>	<mark>015-36.4</mark>	0(58.58) / 37.60(60.51)	

PROJ I.D.: 0812000057 <u>EA: 08-0R3104</u>		FHWA:	REVISED:04-24-2019	
Project Time Began: December 26, 2019 Location : In Riverside County along SR-74 in Lake Elsinore at Van Locations from Macy Street to 0.1 Mile East of Lakeshore Drive Delivery : Reconstruct sidewalks, curb ramps and driveways	rious	RIV-074 14.30(23	<mark>-12.10(19.47)</mark> / 3.01)	
PROJ I.D.: 0814000223 EA: <u>08-1C0914 </u>		FHWA	REVISED:12-21-2016 ACNHP-P060(147)E	
Project Time Began: June 06, 2016 Location : Construction on State Highway in Riverside County from Separation to Gilman Springs Road and 1.5 Miles west of Jack Ral Route 60/10 Separation. Delivery : Mill and overlay mainline pavement, shoulders, ramps, i digouts	bbit trail to	33.10 RIV-0	0 <mark>60-12.20(19.63)</mark> / 0(53.27) 0 <mark>60-26.50(42.65)</mark> / 0(48.92)	
PROJ I.D.: 0812000339 EA: <u>08-1C64A4 </u>	fhwa: AC	ST-000C	REVISED:01-14-2020 (454)E	
Project Time Began: August 01, 2019 Location : Route 60 in Riverside county from Milliken Ave to 60/91/215 interchange. Delivery : Replace wireless communication with Fiber Optic and connect existing.	RIV-060-	-R0.00(0.00) / 12.20(19.63)		
PROJ I.D.: 0814000026 EA: <u>08-1E4604 </u>	FHW	A: ACHSI	REVISED:07-12-2019	
Project Time Began: May 13, 2019 Location : In Riv. Co in and around Hemet from 0.1 Mile West of W Acacia Avenue to Ramona Expressway Delivery : Construct raised median curbs and left turns, and wider shoulders	RIV	-074-37.7	0(60.67) / 44.70(71.94)	
proj i.d.: 0815000059 [Suspended] <u>EA: 08-1F9204]</u>		fhwa: / RMRA	REVISED:12-13-2019 ACSB1NH-X065(114)/	
Project Time Began: January 11, 2019 Location : ALSO RIV 10 R54.3/R56.3, RIV-10 R100.2/R102.2, RIV-10 R147.1/R149.1 RIV 60 18.7/20.7, RIV-86 R19.1/R21.1 VARIOUS LOC ON ROUTES 10, 60 AND 86 Delivery : INSTALL 4 CHANGEABLE MESSAGE SIGNS (CMS) ON F & 1 CMS ON RTE 60 EB AND 1 CMS ON RTE 86 NB	ATIONS	148.10 RIV-06 19.80(3	6-R20.10(32.35) /	
PROJ I.D.: 0816000162 EA: <mark>08-1H1404</mark>	FHW	ACHS	REVISED:12-13-2019 NGH-P060(156)E	
Project Time Began: Location : On State Hwy in Riverside County in Moreno Valley at Sunnymead Boulevard eastbound entrance ramp. Delivery : Construct traffic signal	RIV	<mark>-060-16.</mark> 6	i0(26.71) / 16.60(26.71)	

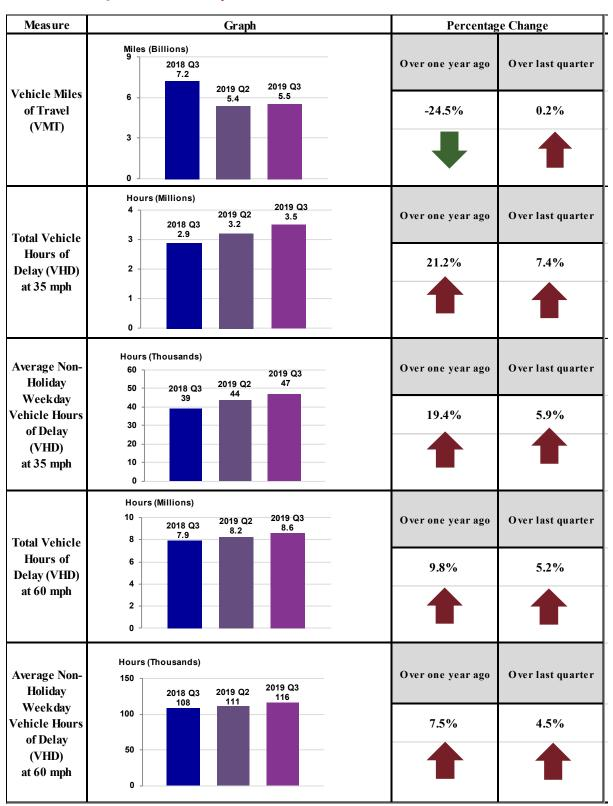
PROJ I.D.: 0817000074 <u>EA: 08-1H5304 </u>	fhwa: A	REVISED:12-13-2019 CSB1ST-000C(491)E		
Project Time Began: November 01, 2019 Location : On Routes 10, 15, 60, 210, and 215 Delivery : Repair detection sites	RIV-010-0.70(1.13) / 154.80(249.12) RIV-015-41.80(67.27) / 47.50(76.44) RIV-060-23.70(38.14) / 29.90(48.12) SBD-010-21.50(34.60) / 24.50(39.43) SBD-015-0.80(1.29) / 183.40(295.15) SBD-210-0.10(0.16) / 32.60(52.46) SBD-215-11.80(18.99) / 16.40(26.39)			
ргој і.д.: 0800020444 <u>EA: 08-34141 EP: 08-17-A-MC-0675 DA: 08-1525 </u>		REVISED:12-31-2019 FHWA: DEM10L-5209(008)		
Project Time Began: February 20, 2018 Location : New bridge over Highway 60 at Potrero Blvd. The brid the City of Beaumont and County of Riverside. Delivery : Bridge and Highway widening	lge is in	RIV-060-28.70(46.19) / 30.20(48.60)		
PROJ I.D.: 0800000668 EA: 08-432304 DA: 08-1515	FHWA: S	REVISED:05-23-2019 TPHPLULN 5459(025)		
Project Time Began: June 13, 2017 P.E. Period Began: March 01, 2019 Location : In Temecula @ I-15/SR-79 South Interchange. Delivery : Realign and resonstruct onramps & offramps	RIV-015-3.00(4.83) / 4.00(6.44) RIV-079-19.60(31.54) / 19.90(32.03)			
PROJ I.D.: 0800000755 <u>EA: 08-475204 EP: 08-14-A-OP-0684 DA: 08-1583 </u>		REVISED:01-18-2019 FHWA: ACNHPI-010-4(064)E		
Project Time Began: April 13, 2015 P.E. Period Began: August 25, 2017 Location : In Riverside County, in the City of Indio, Interstate 10 Jefferson Street. Delivery : Demolish existing bridge and northbound Indio Boule overcrossing, and replace with new six-lane bridge		RIV-010-51.70(83.20) / 53.10(85.45)		

San Bernardino County PROJ I.D.: 0800020201

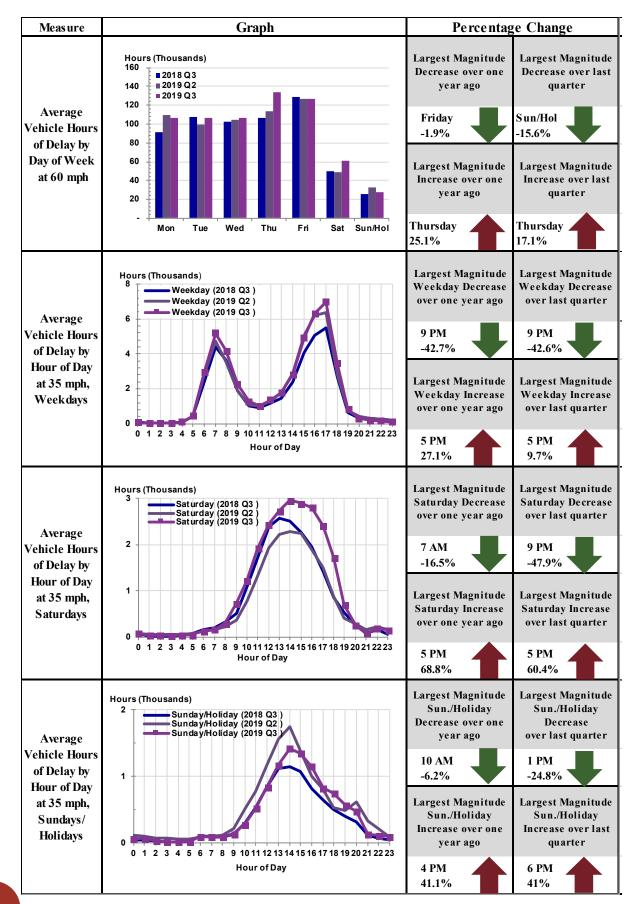
PROJ I.D.: 0800020201	REVISED:11-07-2019
EA: 08-0E1504	FHWA:
Project Time Began: August 23, 2018 Location : Limonite Avenue at I-15 Interchange Improvement Project, in the city of Eastvale and Jurupa Valley Delivery : Interchange Improvement	SBD-015-46.70(75.15) / 49.70(79.98)

Project Time Began: June 03, 2019 Location : In San Bernardino County In and Near Chino at Variou from 0.1 mile west of Pipeline Ave OC to 0.1 Mile East of Benson Delivery : Bridge Replacement, Pipeline Ave, Monte Vista Ave, B	SBD-060-R0.07(0.11) / 3.00(4.83)		
ргој і. <mark>д.:</mark> 18-1001967 <u>ЕА: 08-0F6314 </u>	FHWA:	STPLULN 60	REVISED:01-14-2020
Project Time Began: April 10, 2019 Location : Five miles of US 395 between State Route 18 (Palmdal Road) to Chamberlain Way Delivery : Widening from two to four lanes	le SBD-3	95 <mark>-11.20(18.0</mark>	2) / 16.60(26.71)
PROJ I.D.: 0812000098 <u>EA: 08-0K2914 </u>			REVISED:04-12-2019 M-010-2(265)E
Project Time Began: June 07, 2018 Location : Lane Replacement in San Bernardino County in Redla Orange Street Undercrossing to Redlands Blvd off-ramp undercr Delivery : Lane Replacement		SBD-010-3 33.30(53.5	<mark>80.90(49.73) /</mark> 9)
PROJ I.D.: 0817000114			REVISED:06-18-2019
EA: 08-0Q75U4		FHWA: AC	SB1NH-P060(155)E
EA: 08-0Q/504 Project Time Began: June 08, 2019 Location : IN ONTARIO FR EUCLID AVE UC TO RIV CO LN & NEA RIVERSIDE FROM SBD CO LN TO COUNTRY VILLAGE RD & FRO W/O VALLEY WAY TO JCT 60/91/215 IC Delivery : REPLACEMENT OF TWO OUTSIDE LANES AND CONC SLABS	OM 0.7 MILE		-R4.60(7.40) /
Project Time Began: June 08, 2019 Location : IN ONTARIO FR EUCLID AVE UC TO RIV CO LN & NEA RIVERSIDE FROM SBD CO LN TO COUNTRY VILLAGE RD & FRO W/O VALLEY WAY TO JCT 60/91/215 IC Delivery : REPLACEMENT OF TWO OUTSIDE LANES AND CONC	OM 0.7 MILE	S SBD-060 9.90(15.S	-R4.60(7.40) / 3) REVISED:12-13-2019
Project Time Began: June 08, 2019 Location : IN ONTARIO FR EUCLID AVE UC TO RIV CO LN & NEA RIVERSIDE FROM SBD CO LN TO COUNTRY VILLAGE RD & FRO W/O VALLEY WAY TO JCT 60/91/215 IC Delivery : REPLACEMENT OF TWO OUTSIDE LANES AND CONC SLABS PROJ I.D.: 0817000074	CM 0.7 MILE CRETE FHWA: ACSI RIV-010-0.7 RIV-015-41 RIV-060-23 SBD-010-2 SBD-010-2 SBD-015-0 SBD-210-0	S SBD-060 9.90(15.9 B1ST-000C(4 70(1.13) / 154 .80(67.27) / 4 .70(38.14) / 2 1.50(34.60) / .80(1.29) / 18 .10(0.16) / 32	-R4.60(7.40) / 3) REVISED:12-13-2019 91)E .80(249.12) 7.50(76.44) 9.90(48.12) 24.50(39.43) 3.40(295.15)
Project Time Began: June 08, 2019 Location : IN ONTARIO FR EUCLID AVE UC TO RIV CO LN & NEA RIVERSIDE FROM SBD CO LN TO COUNTRY VILLAGE RD & FRO W/O VALLEY WAY TO JCT 60/91/215 IC Delivery : REPLACEMENT OF TWO OUTSIDE LANES AND CONC SLABS PROJ I.D.: 0817000074 <u>EA: 08-1H5304 J</u> Project Time Began: November 01, 2019 Location : On Routes 10, 15, 60, 210, and 215	CM 0.7 MILE CRETE FHWA: ACSI RIV-010-0.7 RIV-015-41 RIV-060-23 SBD-010-2 SBD-010-2 SBD-015-0 SBD-210-0	S SBD-060 9.90(15.9 B1ST-000C(4 70(1.13) / 154 .80(67.27) / 4 .70(38.14) / 2 1.50(34.60) / .80(1.29) / 18 .10(0.16) / 32 1.80(18.99) /	-R4.60(7.40) / 3) REVISED:12-13-2019 91)E .80(249.12) 7.50(76.44) 9.90(48.12) 24.50(39.43) 3.40(295.15) .60(52.46)

PROJ I.D.: 0814000086 <u>EA: 08-3555V4 </u>	REVISED:01-04-2019 FHWA: ACNHPI-015-1(237)146E STPLN-6208(029)		
Project Time Began: March 23, 2016 Location : In San Bernarino County in Victorville from 0.5 Mile North of Mojave Drive to 1.5 Mile North of Stoddard Wells Road Overcrossing Delivery : Widen I-15, Reconstruct 3 IC'S, Construct 2 new BR and widen 3 BR	SBD-015-42.50(68.40) / 46.00(74.03)		
PROJ I.D.: 0815000168 <u>EA: 08-384234 </u>	REVISED:12-16-2019 FHWA:		
Project Time Began: April 10, 2019 Location : IN SAN BERNARDINO AND RIVERSIDE COUNTIES IN AND NEAR REDLANDS AND YUCAIPA FROM 0.1 MILE WEST OF ALABAMA STREET T MILE EAST OF COUNTY LINE ROAD Delivery : Install Fiber Optic System and Modify Existing Electrical System	SBD 010 20 40/47 21\ /		

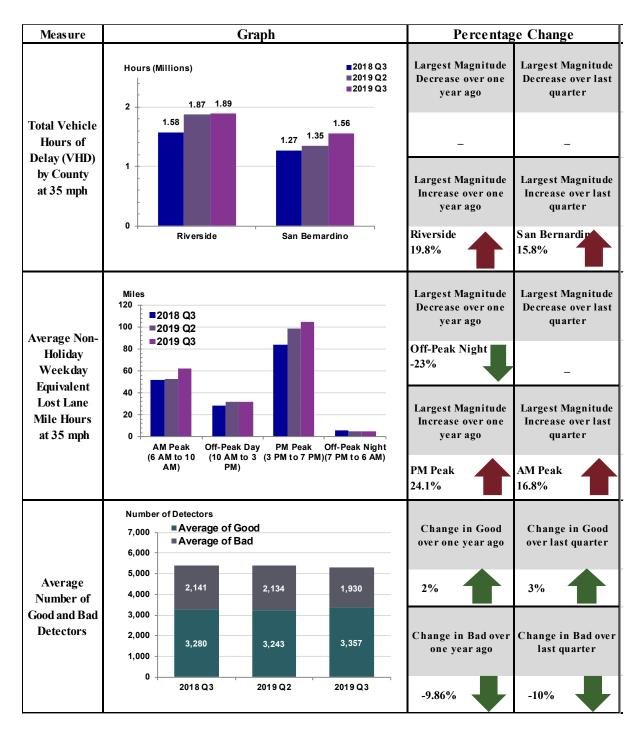


2019 Third Quarter Mobility Statistics District 8



District 08 Mobility Performance Report 1/8/2020

9



District 08 Mobility Performance Report 1/8/2020

Congestion by Route											
		Vehicle Hours of Delay at 35 mph			Difference 2019 Q3-2018 Q3		Difference 2019 Q3-2019 Q2		Rank		
Route	County	2018 Q3 2019 Q2 2019 Q3		2019 Q3	Absolute	Percentage	Absolute	Percentage	2018 Q3	2019 Q2	2019 Q3
SR91	Riverside	565963.9	700,575.90	693,502.00	127,538.10	22.53%	(7,073.90)	-1.01%	1	1	1
110	San Bernardino	386928.6	390,694.50	534,007.10	147,078.50	38.01%	143,312.60	36.68%	4	3	2
115	Riverside	400419	346,819.60	522,249.60	121,830.60	30.43%	175,430.00	50.58%	3	5	3
1215	Riverside	440496.8	603,043.50	501,353.60	60,856.80	13.82%	(101,689.90)	-16.86%	2	2	4
115	San Bernardino	377871.3	367,366.50	353,058.20	(24,813.10)	-6.57%	(14,308.30)	-3.89%	5	4	5
1210	San Bernardino	237910.1	331,736.20	330,407.90	92,497.80	38.88%	(1,328.30)	-0.40%	6	6	6
SR60	San Bernardino	141159.5	127,766.30	175,218.60	34,059.10	24.13%	47,452.30	37.14%	7	8	7
SR60	Riverside	104488.7	138,120.20	97,470.70	(7,018.00)	-6.72%	(40,649.50)	-29.43%	8	7	8
1215	San Bernardino	68611.1	79,520.50	89,563.60	20,952.50	30.54%	10,043.10	12.63%	9	9	9
SR71	San Bernardino	58778.3	53,621.10	81,683.40	22,905.10	38.97%	28,062.30	52.33%	10	10	10
SR71	Riverside	41567.8	43,311.00	57,161.00	15,593.20	37.51%	13,850.00	31.98%	11	11	11
110	Riverside	28107.8	38,548.70	22,324.40	(5,783.40)	-20.58%	(16,224.30)	-42.09%	12	12	12
	TOTALS	2,852,303	3,221,124	3,458,000	605,697	21.2%	236,876	7.4%			

*I-10 Riverside County – The data shows a major decrease in delay this could possibly be due to an ongoing paving construction project damaging our vehicle detector sensors in that area.

***SR-60 Riverside County** – We have multiple radar stations on this route, and an ongoing construction project which is adding a lane on both directions of the freeway could be disturbing radar detection due to lanes being shifted.